### THIS IS A TWO-SIDED DOCUMENT



# Adirondack Park Agency

PO Box 99 · 1133 NYS Route 86 Ray Brook, NY 12977 Tel: (518) 891-4050 www.apa.ny.gov

## APA General Permit 2005G-3R Certificate

Permit # 2002-0042C

Certificate for Replacement of or Installation of Certain New Telecommunications Antennas on Existing Towers or Other Tall Structures

To the County Clerk: Please index this permit in the grantor index under the following names:

- 1. SprintCom, LLC (subsidiary of T-Mobile USA)
- 2. DeChantal Apartments, Inc.

This certificate under General Permit 2005G-3R is granted to SprintCom, LLC (subsidiary of T-Mobile USA) and DeChantal Apartments, Inc., authorizing the replacement or installation of new telecommunications infrastructure in an area classified Hamlet by the Official Adirondack Park Land Use and Development Plan Map in the Village of Saranac Lake, Town of Harrietstown, Franklin County.

This authorization shall expire unless recorded in the Franklin County Clerk's Office within 60 days of issuance of a signed and notarized permit. The signed and notarized permit shall be recorded in the names of all persons listed above and in the names of all owners of record of any portion of the project site on the recordation date.

The project shall not be undertaken or continued unless the project authorized herein is in existence within five years of the date the permit is recorded in the Franklin County Clerk's Office. The Agency will consider the project in existence when the authorized structure has been completed.

This certificate does not convey any right to trespass upon the lands or interfere with the riparian rights of others in order to undertake the authorized project, nor does it authorize the impairment of any easement, right, title or interest in real or personal property.

Nothing contained in this certificate shall be construed to satisfy any legal obligations of the permittee to comply with all applicable laws and regulations or to obtain any governmental approval or permit from any entity other than the Agency, whether federal, state, regional or local.

#### PROJECT SITE

The project site is a 1±-acre parcel of land located on Church Street in the Village of Saranac Lake, Town of Harrietstown, Franklin County in an area classified Hamlet on the Adirondack Park Land Use and Development Plan Map. The site is identified as Tax Map Section 447.78, Block 4, Parcel 1, and is described in a deed dated September 30, 1971 from J.M.J. Housing Development Fund Company, Inc. to DeChantal Apartments, Inc. dated September 30, 1971 and recorded October 4, 1971 in the Franklin County Clerk's Office at Liber 454 of Deeds at Page 556.

General Permit 2005G-3R Project: 2002-0042C

The project site is improved by the 116.75-foot-tall DeChantal Apartment building. Telecommunications antennas and equipment are mounted on the northern, southern, and western faces of the building's elevator penthouse, as referenced in Agency Compliance Letter 2002-0042B. The centerline mounting height of the equipment is 113 feet above ground level (AGL).

#### PROJECT DESCRIPTION AS PROPOSED

This project as conditionally approved herein involves the following on the penthouse of the DeChantal Apartment building at the existing antenna centerline elevation of 113 feet AGL: removal of 6 existing panel antennas and 9 Remote Radio Units (RRU's); and installation of 9 new antennas, 6 RRU's, and related infrastructure.

The project is shown on 14 sheets of plans titled "Site Number: UP30698A; Site Name: Saranac Lake RT; Site Address: 60 Church Street, Saranac Lake, NY, 12983; Site Type: Rooftop; Market: Upstate New York; Configuration: 67E5D998E 6160," prepared by AirOSmith Development and Engineering, last revised April 13, 2023, and received by the Agency on May 15, 2023 (Project Plans):

- T01, Title Sheet;
- GN01, General Notes;
- A01, Overall Site Plan;
- A01A, Partial Roof Plan;
- A02, Enlarged Equipment Plan;
- A03, Elevation View;
- A04, Antenna Orientation Plan & RF Schedule:
- A05 & A06, Equipment Details;
- A07, Plumbing Diagram & Color Coding:
- E01, Utility Routing Plan;
- E02, Utility Notes & Details;
- G01, Grounding Layout; and
- · G02, Grounding Details.

Reduced-scale copies of Sheet A01 (Overall Site Plan) and Sheet A04 (Antenna Orientation Plan & RF Schedule) of the Project Plans are attached to this certificate for easy reference. The original, full-scale maps and plans described in this paragraph are the official plans for the project, with copies available upon request from Adirondack Park Agency headquarters in Ray Brook, New York.

#### CONDITIONS

This certificate is binding on the applicants, all present and future owners of the project site and all contractors undertaking all or a portion of the project. Copies of this certificate and the Project Plans shall be furnished by the applicants to all subsequent owners or lessees of the project site prior to sale or lease. All deeds conveying all or a portion of the lands subject to this permit shall contain references

General Permit 2005G-3R Project: 2002-0042C

to this permit as follows: "The lands conveyed are subject to Adirondack Park Agency General Permit 2005G-3R Certificate for Project 2002-0042C issued June 8, 2023, the terms and conditions of which are binding upon the heirs, successors and assigns of the grantors and all subsequent grantees."

2. Subject to the conditions stated herein, this certification authorizes the installation of new telecommunications antennas and related infrastructure on the elevator penthouse of the DeChantal Apartment building in the locations shown and as depicted on the Project Plans referenced herein. The antennas shall be located as shown on the Project Plans referenced herein, with the top of the antennas no higher than 117 feet above ground level (centerline elevation of 113 feet above ground level).

Any change to the location, dimensions, or other aspect of the development authorized herein, including the construction of any new tower or the addition to the authorized tower of any new antenna or other equipment, shall require prior written Agency authorization.

- The authorized antennas and related infrastructure shall be colored with a nonreflective or matte finish to match and blend with the existing elevator penthouse upon which they are mounted.
- 4. Installation of any lighting on or directed toward the elevator penthouse on the DeChantal Apartment building shall require prior written Agency authorization.
- 5. All signs associated with the authorized telecommunications equipment on the project site shall comply with the Agency's "Standards for Signs Associated with Projects" [9 NYCRR Part 570, Appendix Q-3].
- 6. The Agency shall be provided with color photographs showing the completed antennas and related infrastructure within 30 days of project completion. All photographs must clearly identify the date the picture was taken, the location of the photograph, and the lens size employed. Photographs shall be taken on a clear day with little cloud cover.
- 7. The authorized antennas shall be removed from the project site within one year of discontinuance of use for telecommunications purposes.

General Permit 2005G-3R Project: 2002-0042C

CERTIFICATION issued this 8th day of June, 2023.

ADIRONDACK PARK AGENCY

BY.

David J. Plante, AICP CEP

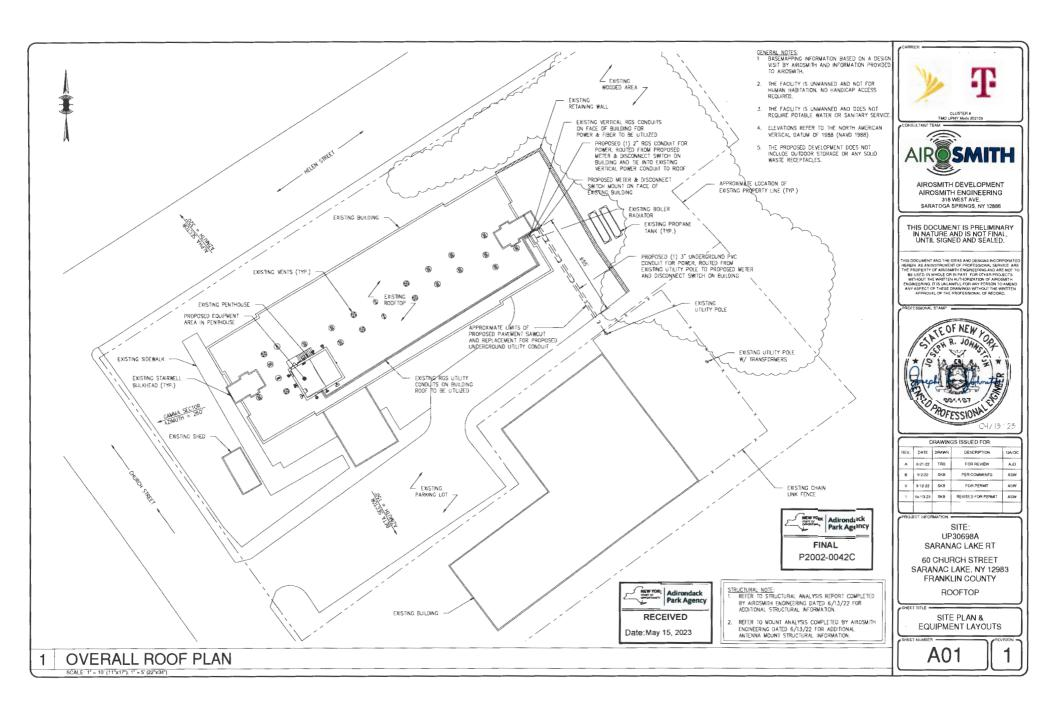
Deputy Director, Regulatory Programs

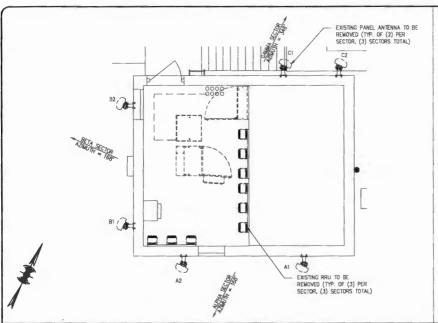
STATE OF NEW YORK COUNTY OF ESSEX

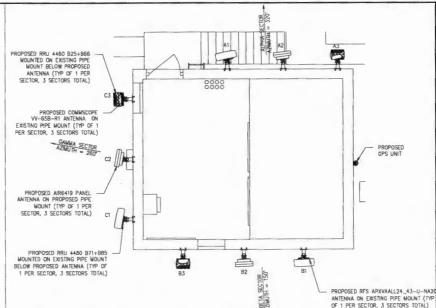
On the day of the in the year 2023, before me, the undersigned, a Notary Public in and for said State, personally appeared David J. Plante, personally known to me or proved to me on the basis of satisfactory evidence to be the individual whose name is subscribed to the within instrument and acknowledged to me that they executed the same in their capacity, and that by their signature on the instrument, the individual, or the person upon behalf of which the individual acted, executed the instrument.

Notary Public

Stephanie L Petith
Notary Public, State of New York
Reg. No 01PE6279890
Qualified in Franklin County
Commission Expires April 15, 20







ANTENNA ORIENTATION PLAN (EXISTING)

2 ANTENNA ORIENTATION PLAN (PROPOSED)

			ANTENN	A AND	RADIU M	TOUEL IN	IUMBEK:	(FROM BEHIND)			
SECTOR	EXISTING/ PROPOSED	BAND	ANTENNA	ANTENNA © HEIGHT	AZIMUTH	MECH	ELEC TILT	RRU	TMA/DIPLEXER	CABLE LENGTH	CABLE
SECTOR 1	PROPOSED	G1900, L1900, U2100, L2100	(1) RFS APXVAALL24_43-U-NA20	113'-0"	320*	O"	7/7	(1) RRU 4480 B71+B85 (P) (1) RRU 4460 B25+B65 (P)		145'-0"	(3) 6x24 HCS. (P)
	PROPOSED	L2500, N2500	(1) ERICSSON AIR 6449 B41	113'-0"	320*	o,	2°/2			145'-0"	
	PROPOSED	G1900, L1900, U2100, L2100	(1) COMMISCOPE VV-658-R1	113'-0"	320	o-	2/2	a		145'-0"	
			ode rep						~-		
SECTOR 2	PROPOSED	G1900, L1900, U2100, L2100	(1) RFS APX16DWV-16DWV-S-E-A20	113'-0"	150°	σ	T/T	(1) RRU 4480 B71+885 (P) (1) RRU 4460 B25+B66 (P)		145'-0"	
	PROPOSED	L2500, N2500	(1) ERICSSON AIR 6449 B41	113'-0"	150*	0-	2/2			145'-0"	
	PROPOSED	G1900, L1900, U2100, L2100	(1) COMNISCOPE VV-858-R1	113'-0"	150°	o.	2/2		-,-	145'-0"	
SECTOR 3	PROPOSED	G1900, L1900, U2100, L2100	(1) RFS APX16DWV-16DWV-S-E-A20	113'-D"	260*	0,	2*/2*	(1) RRU 4480 B71+B85 (P) (1) RRU 4460 B25+B66 (P)		145'-0"	
	PROPOSED	L2500, N2500	(1) ERICSSON AIR 6449 B41	113'-0"	260	0"	2'/2'			145'-0"	
	PROPOSED	G1900, L1900, U2100, L2100	(1) COMMISCOPE VV-65B-R1	113'-0"	260*	0,	2./2.			145'-0"	





		ROFE	SSIONAL O4/13	0/25				
DRAWINGS ISSUED FOR:								
REV.	DATE	DRAWN	DESCRIPTION	QAYQO				
A	6/21/22	TRB	FOR REVIEW	AD				
8	9/2/22	SKB	PER COMMENTS	ASW				
0	9/12/22	SKR	FOR PERMIT	ASW				

AIROSMITH DEVELOPMENT

AIROSMITH ENGINEERING 318 WEST AVE. SARATOGA SPRINGS, NY 12666

THIS DOCUMENT IS PRELIMINARY IN NATURE AND IS NOT FINAL, UNTIL SIGNED AND SEALED.

SITE: UP30698A SARANAC LAKE RT

04-13/23 SKB REVISED FOR PERMIT ASW

**60 CHURCH STREET** SARANAC LAKE, NY 12983 FRANKLIN COUNTY

ROOFTOP

ANTENNA ORIENTATION PLAN & RF SCHEDULE

A04

3 RF SCHEDULE

SCALE: NOT TO SCALE